







Cautionary Note Regarding Forward-Looking Statements

This presentation contains or incorporates by reference "forward-looking statements" and "forward-looking information" under applicable Canadian securities legislation. Forward looking information includes, but is not limited to information with respect to the Company's strategy, future plans, objectives or goals, including exploration plans at its mineral properties, planned or anticipated capital raises, planned or anticipated budgets and potential for future estimated mineral resources. The Company cautions readers that forward looking information is based on certain assumptions and risk factors that could cause actual results to differ materially from the expectations of the Company included in this presentation. Forwardlooking statements are characterized, but not limited to, words such as "believes", "anticipates", "expects", "estimates", "may", "could", "would", "will", or "plan". These statements are based on information currently available to the Company and the Company provides no assurance that actual results will meet management's expectations. Since forward-looking statements are based on assumptions and address future events and conditions, by their very nature they involve inherent risks and uncertainties. Actual results relating to, among other things, results of exploration, metallurgical testing, project development, reclamation and capital costs of the Company's mineral properties, and the Company's financial condition and prospects, could differ materially from those currently anticipated in such statements for many reasons such as, but are not limited to: failure to identify mineral resources; failure to convert estimated mineral resources to reserves; the preliminary nature of metallurgical test results; delays in obtaining or failures to obtain required governmental, environmental or other project approvals; political risks; uncertainties relating to the availability and costs of financing needed in the future; changes in equity markets, inflation, changes in exchange rates; fluctuations in commodity prices; delays in the development of projects; capital and operating costs varying significantly from estimates and the other risks involved in the mineral exploration and development industry. This list is not exhaustive of the factors that may affect any of the Company's forward-looking statements. These and other factors should be considered carefully and readers should not place undue reliance on the Company's forward-looking statements. Although the Company believes that the assumptions and factors used in preparing the forward-looking information in this corporate presentation are reasonable, undue reliance should not be placed on such information, which only applies as of the date of this corporate presentation, and no assurance can be given that such events will occur in the disclosed time frames or at all. The Company disclaims any intention or obligation to update or revise any forward-looking information, whether as a result of new information, future events or otherwise, other than as required by law.

Qualified Person

Peter C. Hubacheck, P. Geo., consulting geologist to New Break Resources Ltd., and a Qualified Person as defined by National Instrument 43-101 ("NI 43-101"), has reviewed and approved the technical disclosure in this presentation.



The NEW BREAK Value Proposition CSE: NBRK (Listed September 7, 2022)



CANADIAN GOLD ASSETS – With the recent price of gold over US\$2,300 per ounce and a weak Canadian dollar relative to the U.S. dollar, **the gold price in Canadian dollars is over CDN\$3,000 per ounce.** Canadian gold focused assets offer **SAFE AND SUPERIOR VALUE.**



CANADA – has a strong history of mining in proven gold camps and rapidly expanding gold production in Nunavut, a vast underexplored northern frontier. Add Flow-Through financing tax incentives, specifically for Canadian mineral exploration, and Canada is **ONE OF THE BEST JURISDICTIONS IN THE WORLD FOR MINERAL EXPLORATION AND DEVELOPMENT.**



PEOPLE & PARTNERSHIPS – EXPERIENCED MANAGEMENT TEAM AND ADVISORS that have worked extensively in Canadian mineral exploration and in Ontario and Nunavut, firmly believe that Corporate Social Responsibility (CSR) is key to success, and are supported by a **STRONG TECHNICAL TEAM** of experts, including Orix Geoscience Inc.



STRATEGY – Acquire a combination of drill ready gold exploration assets in **PROVEN GOLD CAMPS** (Cadillac-Larder Lake) and highly prospective properties in vastly underexplored Kivalliq Region, **NUNAVUT**, leveraging new geological thinking and key partnerships.



CAPITAL – COMPETITIVE MARKET CAPITALIZATION & TIGHT SHARE STRUCTURE with strategic and supportive long-term shareholders, provide a superior investment opportunity.





Capital Structure

Current capital structure:

\$ amounts in Canadian Dollars		As at March 31, 2024
	Gross Proceeds	Shares Outstanding
Hard dollar financings	\$1,868,400	25,499,500
Flow-through financings	\$2,051,481	15,988,300
Option and warrant exercises	\$421,767	3,434,800
Property Payments	\$383,000	4,900,000
Shares Outstanding	\$4,724,648	⁽¹⁾ 49,822,600
Outstanding Options at \$0.10		3,800,000
Outstanding Warrants at \$0.12		1,000,000
Outstanding Warrants at \$0.15		1,301,000
Outstanding Warrants at \$0.20		1,073,850
Outstanding Warrants at \$0.35		1,338,000
Fully Diluted Outstanding		58,335,450

(1) Shares currently held in escrow 1,967,850

- Began trading on the Canadian Securities Exchange (the "CSE") on September 7, 2022 under the symbol NBRK.
- 10,299,000 shares have traded from September 7, 2022 to March 31, 2024 (52 week range \$0.04 \$0.165).
- 7,412,504 shares traded in the 1st year of trading on the CSE. Current Market Capitalization approximately \$3.7 million.



Experienced Management



Michael Farrant, B.Comm., CPA, CA - President, Chief Executive Officer and Director

Mr. Farrant has over 27 years experience in gold mining, including President and CEO of Sierra Minerals Inc., a TSX listed Mexican gold producer (now Goldgroup Mining Inc.), CFO of junior gold producers and explorers, past VP Treasurer and Operations Controller with Kinross Gold Corporation and Corporate Controller with Barrick Gold Corporation. Mr. Farrant was co-founder, President and CEO of Commonwealth Silver and Gold Mining Inc., sold to Marlin Gold Mining Ltd. in 2015. Mr. Farrant received a Bachelor of Commerce (Honours) from Queen's University in 1992 and earned his CA in 1995 with Coopers & Lybrand (now PwC).



Bill Love, B.Sc. (Geology), MBA - Vice-President, Exploration

Mr. Love is a geologist who has been involved in mineral exploration in Canada for the last 35+ years. He was part of the discovery team for the world-class Hemlo deposit. Mr. Love was also an institutional equity salesperson in London, England for a Canadian brokerage firm and spent the last 15 years as a venture capitalist and a corporate finance specialist in a variety of resource and technology companies. Mr. Love received a Bachelor of Science (Honours) in Geology from Lakehead University in 1981 and a Masters of Business Administration from Saint Mary's University in 1984.



Jim O'Neill, B.B.A., CPA, CA – Chief Financial Officer and Corporate Secretary

Mr. O'Neill has over 30 years' experience as a finance executive with multi-national businesses operating in Canada, the USA, the UK, Turkey and Kenya. His extensive public company financial management and governance experience spans junior mining exploration, development and operations, including appointments as CFO and Corporate Secretary of Aldridge Minerals Inc. and Virtus Mining Ltd. He currently serves as CFO and Corporate Secretary of Red Pine Exploration Inc. and Western Gold Exploration Ltd. and as CFO of Waseco Resources Inc. Mr. O'Neill received a Bachelor of Business Administration (Honours) from Wilfrid Laurier University in 1982 and earned his CA in 1985 with Ernst & Whinney (now KPMG).



Experienced Board – Independent Directors







Mr. Malim's experience includes over 40 years in mining finance and mine development. For over a decade he served as a founding member and award-winning analyst with the James Capel & Co. mining team. In 1981, he founded the London based Lion Mining Group, a full service mining finance and fund management business, which financed numerous notable companies and projects, including Diamond Fields Resources and the Blackdome and Snip gold mines in British Columbia. Mr. Malim has served on the boards of several Canadian publicly listed mining companies in executive and non-executive roles and has been published in various mining publications. He was also founding partner of Chevallion Partners Ltd., a London based mining finance and risk management partnership.

Gordon G. Morrison, B.Sc. (Geology) – Independent Director

Mr. Morrison brings 50+ years of experience in the mining industry, covering all aspects of geoscience applications across all mining methods from a wide range of underground methods to large scale open pit operations. As one of Canada's most successful mine finders, he was the leader or member of exploration teams that discovered 13 major polymetallic and precious metal deposits, 6 of which are producing mines, and 4 are in the feasibility stage. His extensive success and experience stems from his 32 years with Inco Limited (now Vale), followed by senior roles with FNX Mining Company Inc., Quadra FNX Mining Ltd. and KGHM International Ltd. and then as President of TMAC Resources Inc., where he gained experience in Nunavut working on the Hope Bay gold deposit. His ability to collaborate, look at the rocks, and integrate a variety of geological, geochemical, and geophysical information makes him one of the leading explorers in the industry today.



Thomas Puppendahl, M.Sc., MBA, Independent Director

Mr. Puppendahl has over 28 years experience in global capital markets as a strategist, portfolio manager, investment banker and analyst. He is the founder & managing partner of Chancery Asset Management, an independent strategic advisory firm based in Singapore, specialising in precious metals and natural resources. He is also a co-founder of a gold streaming & royalty company providing development capital to emerging gold producers. Mr. Puppendahl worked in mergers and acquisitions, private equity, emerging markets and management consulting with Merrill Lynch, Ermgassen & Co. and the Monitor Group in London and Mumbai. Mr. Puppendahl holds Master's degrees in both Physics and Business Administration from RWTH Aachen University, Germany.



Experienced Non-Independent Directors and Committees



Ashley Kirwan, M.Sc., P. Geo., Director

Ms. Kirwan is a geologist with over 12 years experience in the mining industry. She was part of the advancement of exploration and production assets within the Sudbury Basin (KGHM Mining formally QuadraFNX Mining), Nunavut, Nevada, and Ecuador. Ms. Kirwan is also the co-founder, President and CEO of Orix Geoscience Inc. a geological consulting firm recognized for their technical excellence, industry partnerships, and workplace culture. Ms. Kirwan received both a Bachelor of Science (Honours) and a Master of Science in Geology from Laurentian University.

(1) As a result of her role as President, CEO and Director of Orix Geoscience Inc., which provides geological consulting services to New Break, Ms. Kirwan is deemed to be non-independent.



Michael Skutezky, B.A., L.L.B., Director

Mr. Skutezky has over 30 years experience in the financial sector in Canada including, Assistant General Counsel of RBC Royal Bank, where he focused on International and Canadian Project financing and Senior VP Personal Trust, National Trust Company. Mr. Skutezky has served as an officer, counsel and director of several private and public companies and has been a founder in the going public and listing of several TSX, TSX-V and CSE resource sector companies. Mr. Skutezky holds a B.A. in Business from Bishop's University and an L.L.B. from Dalhousie Law School. He is a member of the Canadian and International Bar Associations and the Law Society of Upper Canada.

Audit Committee

Chair – Thomas Puppendahl (Independent), Members – Andrew Malim (Independent) and Ashley Kirwan (Non-Independent)

Compensation, Governance and Nominating Committee

Chair – Ashley Kirwan (Non-Independent), Members – Andrew Malim (Independent) and Thomas Puppendahl (Independent)





Industry Leading Technical Team & Advisors

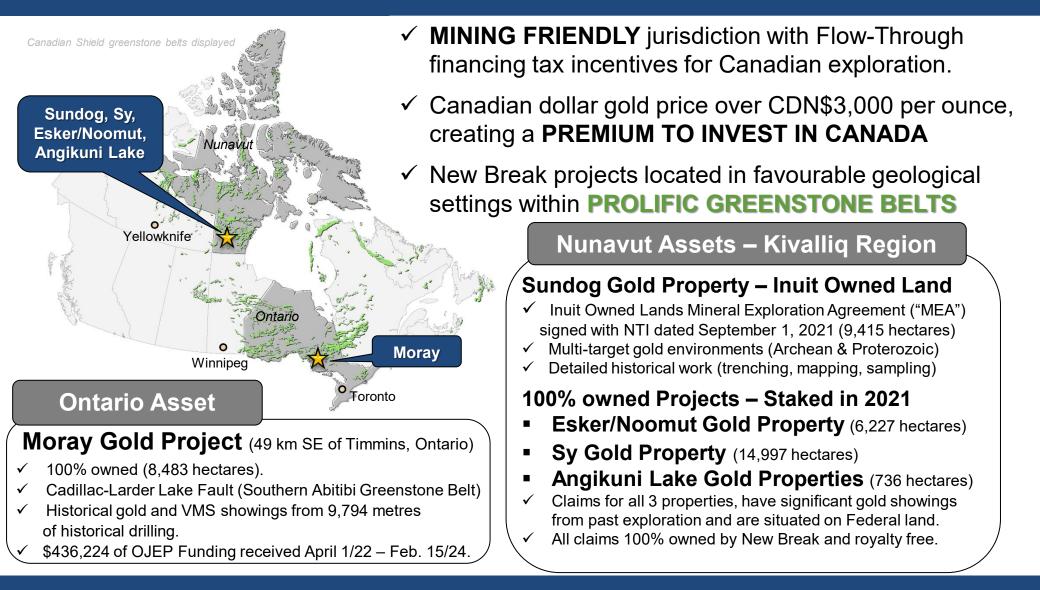


Ken Reading, Prospector Advisor (Nunavut)	Ken is a renowned Canadian prospector/geologist whose career began in the 1940's and has spanned decades, including multiple field seasons working in Nunavut. In the early to mid 1980's, he staked and explored the Sy Gold Project for Pan Ocean Explorations Inc. and Homestake Mineral Development Co. He is regarded as the originator of the Sundog Gold Project, which he staked in June 1986 for Abermin Corporation. He spent the 1986 and 1987 field seasons performing exploration work at Sundog which included the collection of rock chip and panned concentrate samples and trenching. From 1989 through the early 1990's, Ken prospected within Kivalliq Region for Comaplex Minerals Corp., including at Meliadine, now a significant gold mine operated by Agnico Eagle Mines Limited. In 2013, Ken returned to Sundog and collected 18 lithological samples for further characterization and most recently visited Sundog in September 2023.
John Todd Former Government Minister of Northwest Territories Advisor (Nunavut)	John served in the Northwest Territories government from 1991-1999, as Minister of multiple portfolios including Finance, Economic Development, Transportation and Mines, Energy and Resources. He worked to establish the Nunavut territorial government and negotiated an initial transfer of \$626 million to Nunavut from the Government of Canada. Mr. Todd is an advocate for Inuit private development corporations to help advance commerce in Nunavut. Mr. Todd provided key advice to Cumberland Resources prior to being acquired by Agnico Eagle Mines Ltd. in 2007 and worked closely with the executive team at Agnico Eagle with respect to the Meadowbank & Meliadine gold mines.
Peter C. Hubacheck, B.Sc. <i>P. Geo., Qualified person</i>	Peter bring over 40 years of exploration and resource geology experience in gold, silver and base metal projects in Canada and the United States. Peter was part of several exploration discoveries and successful development teams, including Texasgulf and Agnico Eagle Mines Ltd.
Orix Geoscience Inc.	Orix is a geological firm hosting a team of 70+ geology and geomatic professionals. Orix partners with exploration and mining companies, to integrate datasets and increase the geological understanding of projects, enabling stakeholders to make informed decisions that increase shareholder value.
Exiro Minerals Corp. Exico Strategic Partner	Strategic partner and 4.8% shareholder, Exiro's highly experienced technical team combines modern technology with traditional methods and historical paper data offering opportunities for additional project acquisitions.





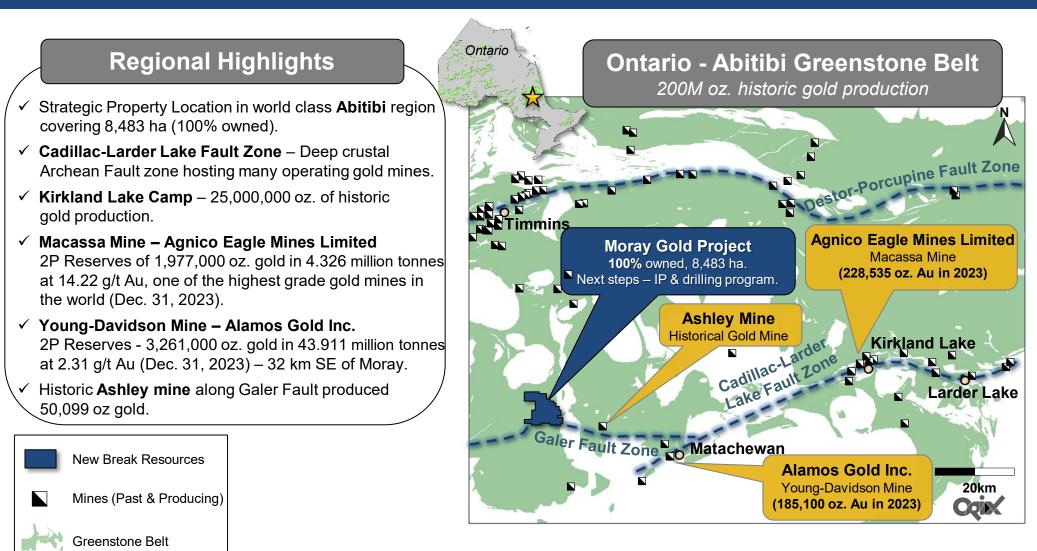
Exploring for Gold in Canada







Strategic Ontario Property Location





Moray Gold Project - Matachewan, Ontario

HIGHLIGHT: Compelling drill intersections of gold mineralization that have never been followed up in the world-class Abitibi Greenstone Belt. **Upcoming IP survey & drilling program planned.** Road access and trucking distance to multiple producing mines and mills in the region, including Young-Davison.

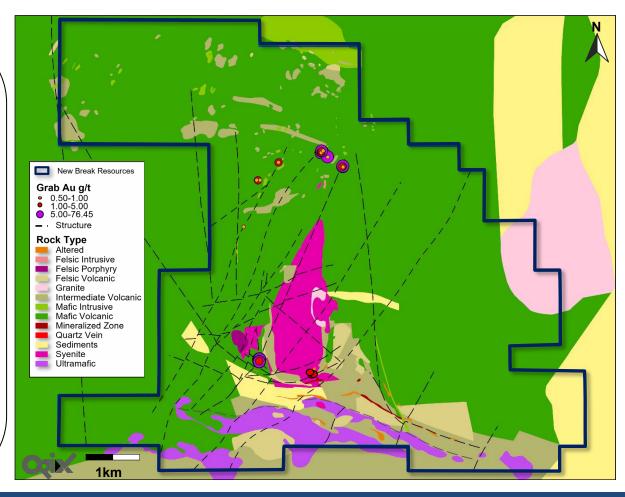
Property Highlights

Ontario

✓ 100% owned
 Geological Setting - Archean Abitibi
 Greenstone Belt with the gold occurring along
 the Galer Lake Fault, a major splay off the
 prolific Cadillac-Larder Lake Fault.

- ✓ Three Principal Exploration Targets:

 (1) Fiset Syenite Target the gold bearing syenites are similar to those that host the Young-Davidson gold mine, 32 km southeast of Moray.
 (2) Moray Unconformity Target possible extension of the Cadillac-Larder Lake Fault.
 (3) Paired Ultramafic Intrusive Target
- ✓ New 3-Year Exploration Permit to Sept. 21/26.
- ✓ MOU with First Nations signed Oct. 22, 2021
- ✓ Survey work VLF, Drone Mag & Till Surveys.
- ✓ Stripping, Washing, Sampling (June/July 2022, Sept./Oct. 2022 and July-October 2023).
- Structural Mapping July-Oct.2022, July-Oct.2023
 OJEP Funding \$436,224 received for work
 Performed from April 1, 2022 to Feb. 15, 2024.







Moray Gold Project – Voyager Zone – New Gold System

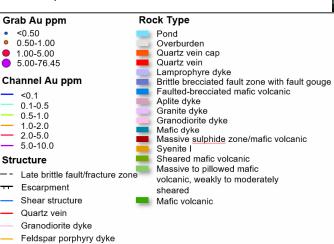
Voyager Gold Zone

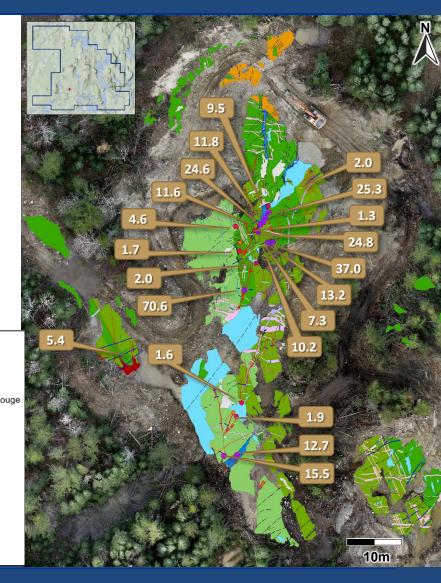
- Shear/extensional gold system.
- NE-SW shear vein N-S extensional/splay veins.
- ➢ Gold is associated with pyrite − local concentrations of up to 20% pyrite.
- The shear and extensional/splay veins have not been drill-tested.

Planned Drilling Program (10-12 holes, 2,500 metres)

- Trench 12 NE following resistivity high into mag low 600 meters in strike length (6 drillholes).
- Fiset Syenite (2 drillholes).
- Rio Tinto sulphide zone (NOR-1 and trace of R-76-2) (2 drillholes).

Estimated Cost: at \$250 per metre (all-in) CDN\$625,000.





April 2024

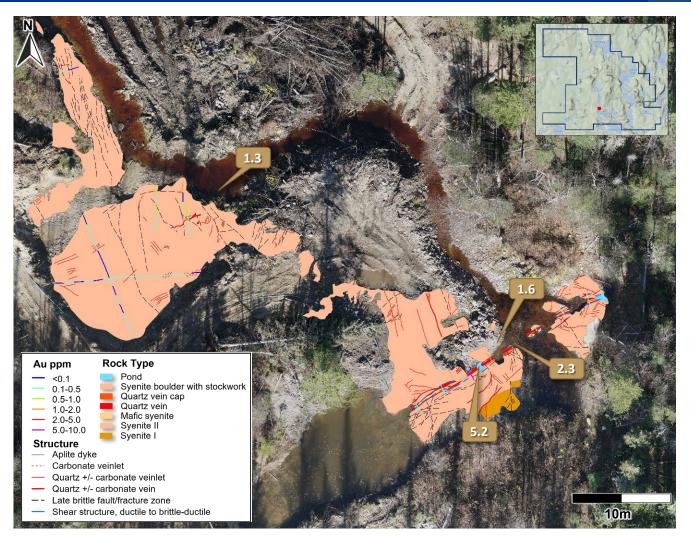


Moray Gold Project – Fiset Zone – Original Vein Zone

Fiset Gold Zone

Ontario

- The main vein zone, up to half a meter wide, is typically associated with a mafic syenite intrusive and brecciated/veined altered syenite.
- Intense stockwork style of cm wide quartz veining proximal to the main vein zone is observed.
- The highest gold values ranging from 1.61 to 5.16 g/t Au are concentrated in the center of the exposed vein.
- Channel sample descriptions revealed up to 2% pyrite within the quartz vein and mostly at the vein's margins.
 Traces of galena are observed locally in the main vein







Nunavut – A Golden Opportunity

- Nunavut was created on April 1, 1999, after separating from the Northwest Territories. It represents 20.4% of Canada's area, covering over 2.0 million km². Iqaluit is the capital.
- It's population is ≈ 39,700, of which 84% are Inuit, meaning "the people".
- ✤ ≈CDN\$119.2 million was spent in 2021 on mineral exploration and deposit appraisal work, with close to 90% focused on gold discoveries, with the remainder mainly on diamonds, copper, zinc and iron.
- ☆ Mineral wealth generated revenue of ≈CDN\$2.51 billion in 2021. ≈CDN\$1.74 billion related to 772,724 ounces of gold production from Agnico Eagle's operating gold mines.
- ✤ Major new player April 19, 2023 B2 Gold Corp. acquired Sabina Gold & Silver Corp.



List of Mines in Nunavut					
Mine	Commodities	Closest Town	Owner	Start	End
Nanisivik Mine	Zinc, lead	Nanisivik	Breakwater Resources	1976	2002
Polaris Mine	Zinc, lead	Resolute	Cominco	1981	2002
			Echo Bay Mines Limited		
Lupin Mine	Gold		Acq. by Kinross Gold 2002	1982	2006
Jericho Mine	Diamond		Tahera Diamond	2006	2008
Meadowbank Mine	Gold **	Baker Lake	Agnico Eagle Mines Ltd.	2010	
Mary River Mine	Iron ^{**}	Pond Inlet	Baffinland Iron Mines	2014	
			TMAC Resources Inc.		
Hope Bay Mine	Gold **	Cambridge Bay	Acq. by Agnico Eagle 2021	2017	
Amaruq Mine	Gold **	Baker Lake	Agnico Eagle Mines Ltd.	2019	
Meliadine Mine	Gold **	Rankin Inlet	Agnico Eagle Mines Ltd.	2019	2034
Qilalugaq Mine	Diamond	Naujaat	North Arrow Minerals		
** Currently in Operation					

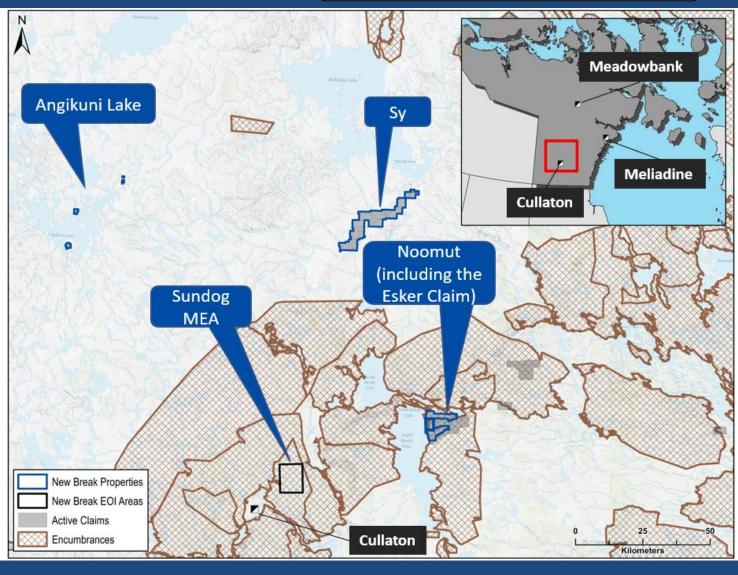


New Break Nunavut Property Portfolio

Nunavut - Kivalliq Region 3.8M oz. historic gold production



Visible Gold in Panned Concentrates





Regional Nunavut Property Locations

Properties Staked in 2021

Esker/Noomut Claims - (6,227 hectares, 323 units)

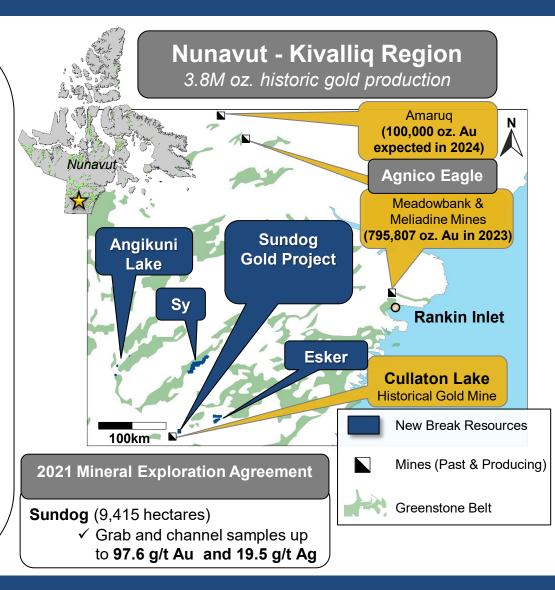
- Esker Gold Zone -1997 drill results Comaplex Minerals Corp.
 2.35 g/t Au over 70.95 m (10.20 m 81.15 m) (hole 97-13)
 8.18 g/t Au over 13.27 m (36.04 m 49.31 m) (hole 97-15)
- ✓ Southern claim block contiguous to 3rd party claim having historical drill results of 4.41 g/t Au over 3.0 m and 18.30 g/t Au over 3.0 m (hole 96-6) and 9.20 g/t Au over 2.5 m (hole 96-7).

Sy Claims - (14,997 hectares, 796 units)

- ✓ Ability to build from proprietary historic work including prospecting, drilling, airborne geophysics (2006).
- ✓ Historical drill results of 3.38 g/t Au over 3.5 m and 3.18 g/t Au over 7.0 m and surface grab samples of up to 38.0 g/t Au.

Angikuni Lake Claims - (736 hectares, 39 units)

- *Robin Zone* grab samples over 1.6 km mineralized zone
 highest grade 11.75 g/t Au, 16.20 g/t Ag, 2.18% Cu (2010)
- AN Zone grab samples over 400 m, up to 71.45 g/t Au,
 1,193 g/t Ag and 6.88% Cu (2010).
- *F13 Zone* Mineralization over 1 km², 44 grab samples
 (2010) 23 >1.0 g/t Au, 19 >1% Cu, 24 >1.0 g/t Ag highest
 grade sample 399 g/t Au, 129 g/t Ag, 8.41% Cu.





Sundog Gold Project - Kivalliq Region, Nunavut

- Nunavut low holding costs on mineral claims.
- ✓ **Mineral Exploration Agreement** with NTI on 9,415 ha.
- Ennadai-Rankin greenstone belt, Abitibi gold and VMS
 style environment
- Region produced 795,807 oz gold in 2023 from Agnico Eagle mines (Meliadine and Meadowbank Complex)

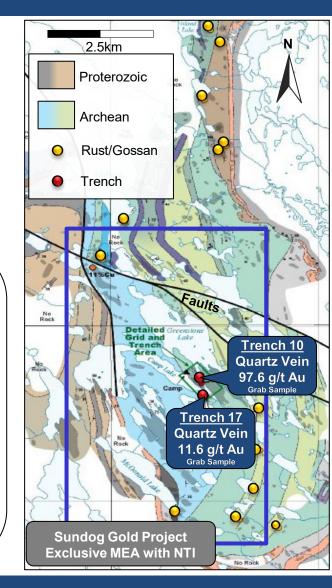
Valuable Historical Work Conducted

- \checkmark Detailed geological and structural mapping
- ✓ 38 detailed trenches
- ✓ Grab and channel samples
 - Gold values up to 97.6 g/t Au
 - Silver values up to 19.5 g/t Ag
- Thin sections and interpretations
- ✓ 2014 report by Kretschmar & Ken Reading
- ✓ June 2021 Invaluable data purchase agreement with Ken Reading.
- ✓ October 2021 MEA with NTI.
- May 2022 Permitting with Nunavut Planning Commission and Kivalliq Inuit Association.

September 2023 Site Visit by Ken Reading



Quartz tourmaline veining, associated with Sundog gold mineralization





Sundog Gold Project – September 2023 Sampling Trip





8 samples were taken with 4 assaying greater than 7.5 g/t Au. 211954, 211958 and 211959 are from new veins not previously sampled.

Sample ID	Туре	Description and Location	Grade (g/t Au) ⁽¹⁾
211954	Rock chip	New quartz vein near 1987 Trench 29	7.56
211957 ⁽²⁾	Grab	Quartz vein sulfide within 1987 Trench 10	8.11
211958	Rock chip	New quartz vein near 1987 Trench 10	9.68
211959	Rock chip	New quartz vein near 1987 Trench 10	8.69

- (1) Grade determined through fire assay.
- (2) A reference sample taken from the same location as sample 211957 exhibits visible gold on the cut surface.

Next Exploration Steps:

New Break plans to undertake a summer 2024 field season at Sundog, subject to regulatory and Inuit approvals and financing, in order to complete the following objectives:

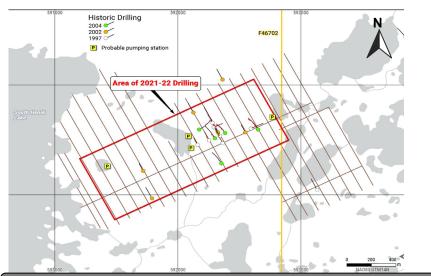
- Systematically sample potentially gold bearing structures and in-situ veins;
- Complete drone magnetics and very low frequency ("VLF") geophysical surveys;
- Complete reconnaissance mapping and sampling along strike length and parallel structures within the Sundog concession;
- Further define gold bearing systems between fine and coarse gold environments; and
- Complete a preliminary drilling program on the Sundog property, the first of its kind.





Esker Claim - Kivalliq Region, Nunavut

Esker claim staked by New Break July 2021 when ground came open. Esker had been planned to be drilled by another entity in 2021-2022.



Compelling Historical Work Conducted

- ✓ Esker Au Zone -1997 drill results (Comaplex Minerals)
- 2.35 g/t Au over 70.95 m (10.20 m 81.15 m) (hole 97-13)
- 8.18 g/t Au over 13.27 m (36.04 m 49.31 m) (hole 97-15)
- 4.0 g/t Au over 5.57 m (hole 97-16)
- 7.24 g/t Au over 5.0 m (hole 97-23)

Compiled data purchased March 2022 for \$10,000.

Esker Claim - Kivalliq Region 1,408 hectares, 73 units



- Major parallel iron carbonate alteration / shear
 / stockwork vein zones along contacts of deformed, altered gabbros.
- Surface grabs > 3.0 g/t Au common along entire length to two adjacent zones.
- ✓ 18 diamond drill holes totaling 3,220 metres, all located by another entity who had planned to drill Esker in 2021-2022.





 \checkmark

Sy - Kivalliq Region, Nunavut



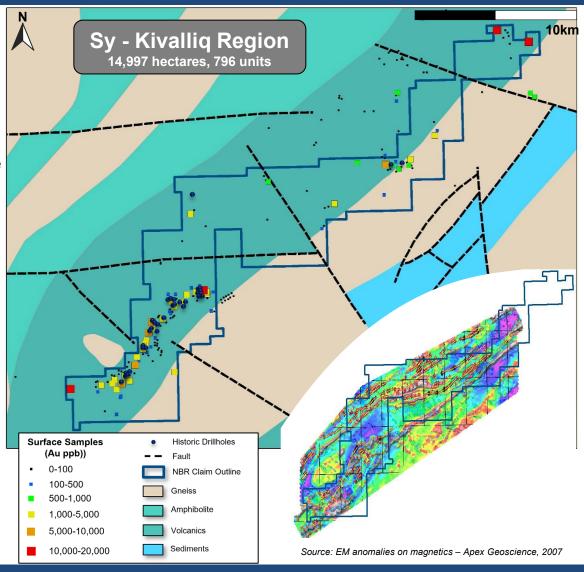
- Gold is associated with sulphides in iron formations and metavolcanics
- Property is prospective for both Gold and VMS occurrences

Hosted in the Yathkyed Lake Greenstone Belt – similar to Woodburn Lake Belt's Meadowbank Gold Deposit and the Rankin Inlet Belt's Meliadine Gold Deposit

Valuable Historical Work Conducted

- ✓ 40 known gold occurrences on Sy limited historic drilling 3.38 g/t over 3.5 m and 3.18 g/t over 7.0 m, samples up 38.0 g/t Au.
- Airborne Geophysics (2007) Mag and EM 690 EM conductors – likely sulphides associated with iron formation and volcanics

Next Steps: Digital transformation and compilation



April 2024



Work Completed & Near-Term Strategic Plan


Project & Corporate Advancement – Completed		2022	2023			
			Q1	Q2	Q3	Q4
Acquisition & Staking Moray Property (Ontario) – Sept. 2020 (1,856 Ha.), Mar.1–Sept.30, 2023 (6,627 Ha.)				\checkmark		
Staked Gold Projects (Nunavut) - (14,997 Ha.), Noomut (4,819 Ha.) and Angikuni Lake (736 Ha.) Esker staked July 2021 (1,408 Ha.) - 1997 drill results 71.0m of 2.35 g/t Au, 13.3m of 8.18 g/t Au	\checkmark					
Data Purchases - Nunavut data (Ken Reading - June 2021), Esker data and Moray IP data (March 2022)						
Sundog Project (Nunavut) – Exclusive Mineral Exploration Agreement signed with NTI – October 2021						
Moray Project – First Nations MOU signed (Oct. 2021), New 3-Year Exploration Permit granted (Sept. 2023)		-				/
2021 and 2022 Hard Dollar Financings: \$0.10 Unit financing (\$842,000) – June 2021 \$0.10 per share financing (\$226,650) increase public shareholders over 150 – Sept. & Nov. 2021 \$0.25 Units (\$20,000) – December 2021, \$0.25 Units – (\$314,500) – March & May 2022						
2021 to 2023 Flow-Through Financings: \$0.12 June 2021 (\$415,200), \$0.30 December 2021 (\$440,100) \$0.15 December 2022 (\$124,500), \$0.15 May 2023 (\$500,700), \$0.10 December 2023 (\$125,000)			\checkmark	/		
Moray Project 2021 – VLF and Drone-MAG surveys completed – August to November 2021						
Nunavut 2021 to 2023 – compile data, land use permits from NPC and KIVIA, Ken Reading trip (Sept. 2023)			\checkmark			
Moray Project 2022 – OJEP awarded, VLF survey, till sampling, stripping, channel sampling, mapping		\checkmark				
Public Listing – Listed on the CSE under the symbol NBRK on September 7, 2022						
Moray Project 2023 – OJEP awarded, stripping, channel sampling, mapping					\checkmark	
Next near term steps: 2024 IP survey and drilling program at Moray.						





CSE: NBRK – Investment Opportunity

- ✓ New Break listed on CSE on September 7, 2022 under the symbol "NBRK".
- Market capitalization under CDN\$4.0 million with only 49,822,600 shares outstanding.
- Ontario Moray Project syenite-hosted gold mineralization similar to Young-Davidson gold mine, operated by Alamos Gold, 32 km away.
- \$436,224 in non-dilutive OJEP Funding received for Moray in past 2 years.
- Nunavut Sundog Project discovered by Ken Reading, visible gold and never drilled.
- Combination of Experienced Management and Board, strong Technical Team, key Advisors and Strategic Shareholders.
- ✓ Focused on Corporate Social Responsibility and building Partnerships to create long-term Sustainable Value.











Contact Information [×]

Michael Farrant – President, CEO and Director mfarrant@newbreakresources.ca 416.278.4149

Bill Love – Vice-President, Exploration wlove@newbreakresources.ca 519.272.6312

Other Information:

Legal Counsel: Peterson, McVicar LLP – Dennis Peterson Auditors: McGovern Hurley LLP Transfer Agent: TSX Trust Company

> New Break Resources Ltd. 110 Yonge Street, Suite 1601 Toronto, ON M5C 1T4